22/01104/APP 14th September 2022 Proposed new recycling building at Grays Recycling Ltd Nether Dallachy Spey Bay Fochabers for Grays Recycling Services Ltd

Comments:

- This application is not a major application but the floor area proposed exceeds 2000m² and under the approved delegation scheme is required to be determined by the Planning & Regulatory Services Committee.
- The application was advertised for neighbour notification purposes.
- No representations have been received.

Procedure:

None.

Recommendation Grant Planning Permission - subject to the following:

Conditions/Reasons

1. The development to which this permission relates must be began not later than the expiration of 3 years beginning with the date on which this permission is granted.

Reason: The time limit condition is imposed in order to comply with the requirements of section 58 of the Town and Country Planning (Scotland) Act 1997 as amended.

- 2. No development shall commence until a Construction Traffic Management Plan (CTMP) has been submitted to and agreed in writing by the Planning Authority in consultation with the Roads Authority. Thereafter the development shall be carried out in accordance with the agreed CTMP at all times. For the avoidance of doubt the CTMP shall include as a minimum the following information:
 - Details of the routes for construction traffic from the A Class Road network to the site;
 - duration of works;
 - construction programme; parking provision, loading and unloading areas for construction traffic:
 - full details of temporary arrangements to safeguard pedestrian movements during the construction period;

- full details of any temporary access;
- measures to be put in place to prevent material being deposited on the public road;
- traffic management measures to be put in place during works including any specific instructions to drivers; and
- a programme of monitoring for all routes identified within the CTMP during construction will be required.

Reason: To ensure an acceptable form of development in terms of the arrangements to manage traffic during construction works at the site.

3. All drainage proposals shall be in accordance with the submitted report entitled Surface Drainage Design Report, by Campbell of Doune Ltd dated July 2022 and approved drawings 2749-031 and 301 and shall be provided in full prior to the first use of the building hereby approved.

Reason: To ensure that surface water drainage is provided timeously and complies with the principles of SuDS; in order to protect the water environment.

4. All planting shall be carried out in accordance with approved plan 2749 -032 rev B and shall be carried out in the first planting season following the completion of the building hereby approved. Thereafter the landscaping and planting shall be maintained as detailed on the approved plan.

Reason: To ensure that the landscaping and associated biodiversity enhancement are timeously provided.

Reason(s) for Decision

The Council's reason(s) for making this decision are:-

The proposal accords with the provisions of the development plan and there are no material considerations that indicate otherwise.

List of Informatives:

THE TRANSPORTATION MANAGER, DIRECT SERVICES has commented that:-

Planning consent does not carry with it the right to carry out works within the public road boundary.

The roads from the A98 to the site (U8E Enzie - Cunninghaugh Road and U9E Auchenhalrig Road) and the road from the site to East of Portgordon (C16E Byres - Tannachy Road) would not be suitable for the movement of construction traffic.

Public utility apparatus may be affected by this proposal. Contact the appropriate utility service in respect of any necessary utility service alterations which have to be carried out at the expense of the developer.

No building materials/scaffolding/builder's skip shall obstruct the public road (including footpaths) without permission from the Roads Authority.

SCOTTISH WATER have commented as follows:

The applicant should be aware that we are unable to reserve capacity at our water and/or waste water treatment works for their proposed development. Once a formal connection application is submitted to Scottish Water after full planning permission has been granted, we will review the availability of capacity at that time and advise the applicant accordingly.

All proposed developments require to submit a Pre-Development Enquiry (PDE) Form to be submitted directly to Scottish Water via our Customer Portal prior to any formal Technical Application being submitted. This will allow us to fully appraise the proposals.

Where it is confirmed through the PDE process that mitigation works are necessary to support a development, the cost of these works is to be met by the developer, which Scottish Water can contribute towards through Reasonable Cost Contribution regulations.

Since the introduction of the Water Services (Scotland) Act 2005 in April 2008 the water industry in Scotland has opened to market competition for non-domestic customers. All Non-domestic Household customers now require a Licensed Provider to act on their behalf for new water and waste water connections. Further details can be obtained at www.scotlandontap.gov.uk

Certain discharges from non-domestic premises may constitute a trade effluent in terms of the Sewerage (Scotland) Act 1968. Trade effluent arises from activities including; manufacturing, production and engineering; vehicle, plant and equipment washing, waste and leachate management. It covers both large and small premises, including activities such as car washing and launderettes. Activities not covered include hotels, caravan sites or restaurants.

If you are in any doubt as to whether the discharge from your premises is likely to be trade effluent, please contact us on 0800 778 0778 or email TEQ@scottishwater.co.uk using the subject "Is this Trade Effluent?". Discharges that are deemed to be trade effluent need to apply separately for permission to discharge to the sewerage system. The forms and application guidance notes can be found here.

SW Public General.

Trade effluent must never be discharged into surface water drainage systems as these are solely for draining rainfall run off.

LIST OF PLANS AND DRAWINGS SHOWING THE DEVELOPMENT				
Reference No. Version No.	Title/Description			
301	Surface Drainage arrangement			
2749-LP	Location plan			
2749-030	Elevations and floor plans			
2479-031	Site plan and sections			
2479-032	Landscaping plan			



PLANNING APPLICATION COMMITTEE SITE PLAN

Planning Application Ref Number: 22/01104/APP

Site Address: Grays Recycling Ltd Nether Dallachy

Applicant Name: Grays Recycling Services Ltd

Plans, drawings and other material submitted to the local authority are protected by the Copyright, Designs and Patents Act 1988 (section 47). You may only use material which is downloaded and/or printed for consultation purposes, to compare current applications with previous schemes and to check whether developments have been completed in accordance with approved plans.

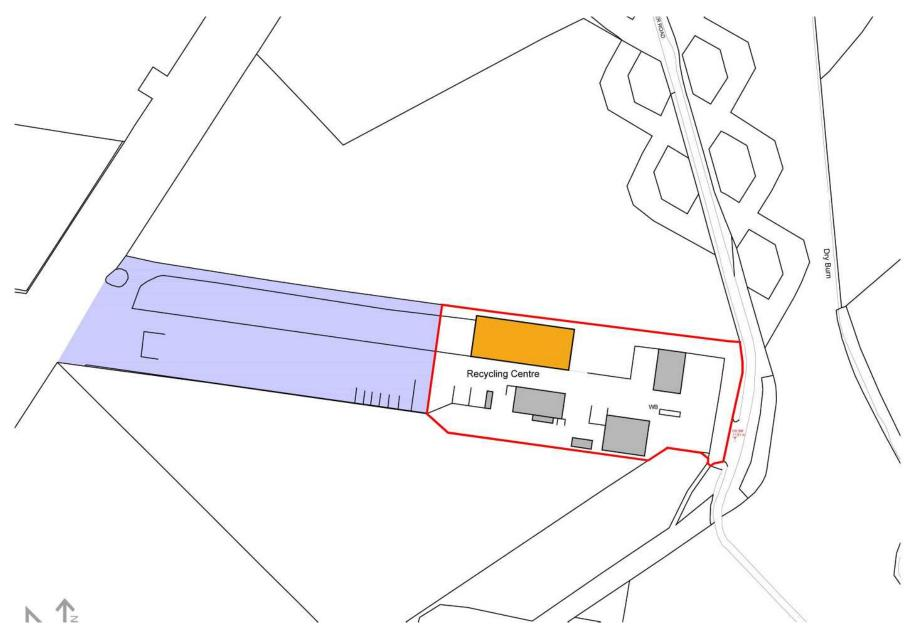
Further copies must not be made without the prior permission of the copyright owner.

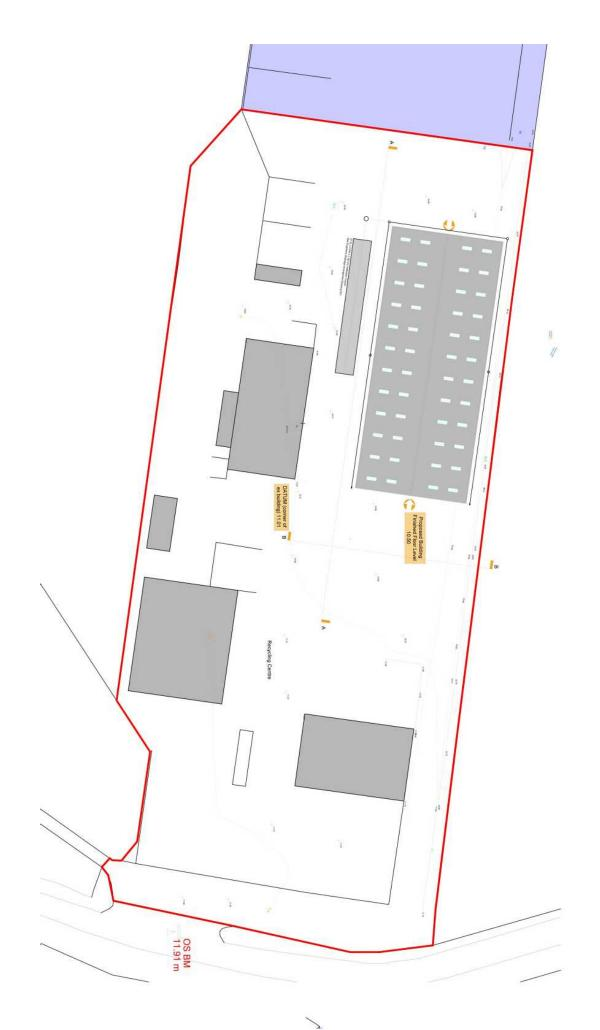
Maps shown in the Planning Committee Report can only be used for the purposes of the Planning Committee. Any other use risks infringing Crown Copyright and may lead to prosecution or civil proceedings. Maps produced within this Planning Committee Report can only be reproduced with the express permission of the Moray Council and other Copyright holders. This permission must be granted in advance.

Location Plan

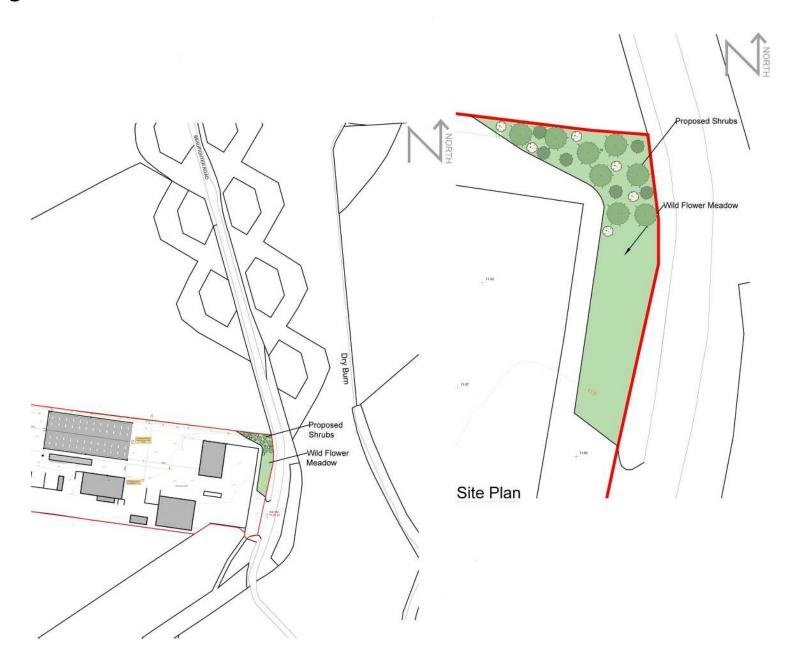


Site Location

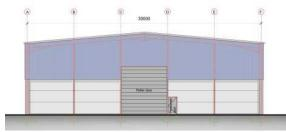





Landscaping

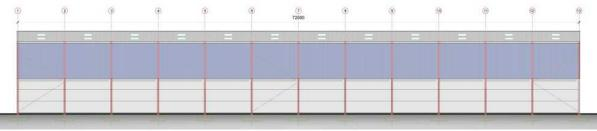


Elevations

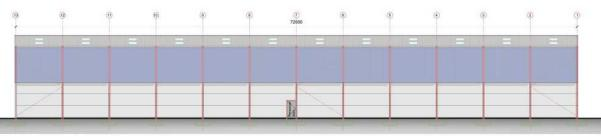


ast Elevation





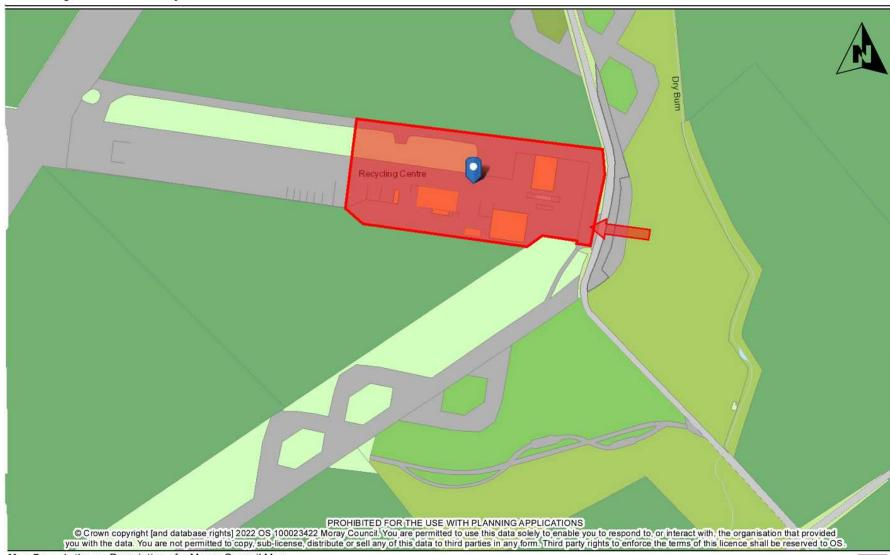
South Elevation



North Elevation Scale 1:200

Photo location plan

Moray Council Map



Map Description: a Description of a Moray Council Map

mondy

Scale: 1:2,798 @ A4



PLANNING APPLICATION: 22/01104/APP

In the event that a recommendation on this planning application is overturned the Committee is reminded of the advice contained on the front page of the agenda for Reports on Applications

1. **THE PROPOSAL**

- This application seeks planning permission for a building to house recycling operations at an existing recycling site.
- The proposed building measures 30m x 72m and will be 10.94m to the ridge.
- The building will have concrete walls with blue metal sheeting on the roof and upper parts of the walls. The blue will match the colour of existing buildings on site.
- The output of the site will remain 20,800 tonnes per year and there will be no increase as a result of this development.
- The operational hours of the site are 0730 1730 Monday Friday and 0730 -1200 on a Saturday. These will not be altered.
- A landscaping plan has been provided.
- A drainage statement and supporting statement have been provided support of the application.

2. **THE SITE**

- The site is an existing recycling business on the edge of the former Dallachy Airfield.
- The site is surrounded by open countryside.
- The site extends to 2ha and includes all of the existing recycling complex.
- There is a collection of buildings on site along with skips and other external storage.
- There is an existing access from the public road which runs to the east of the site.

3. **HISTORY**

09/00856/FUL - Erect a steel portal framed building to form office workshop and secure shredding accommodation at The Old Airfield, Nether Dallachy – Granted 24.11.2009.

06/02545/FUL - Erection of prefabricated office at Disused Airfield, Nether Dallachy – Granted 26.01.2007.

4. **POLICY - SEE APPENDIX**

5. **ADVERTISEMENTS**

5.1 Advertised for neighbour notification expired 30 September 2022.

6. **CONSULTATIONS**

Transportation: No objection subject to a condition relating to the provision of Construction Traffic Management Plan (CTMP).

Environmental Health: No objection

Moray Flood Risk Management: No objection

Contaminated Land: No objection

Archaeology: No objection

Scottish Water: No objection

SEPA: No objection on flood risk grounds. Based on available information there is some uncertainty over the accuracy of the flood maps in this location as there are no records of flooding in the vicinity of the site or within the Dry Burn catchment. However, the proposal relates to an existing site so there will be no increase in the vulnerability of use, and the development will allow materials currently stored outside to be enclosed which would reduce the level of material that could be mobilised in the event of a flood so SEPA would have no concerns in relation to flood risk.

Environmental Protection (waste) – No objection. Welcome the proposal as it will enable containment of material and allow for loading and unloading of vehicles to be done without being impacted by weather conditions. Additional sorting / separation facilities is also an environmental benefit as it will allow more recyclable material to be extracted from waste stockpiles and improving the quantity and quality of recyclable material.

7. OBJECTIONS-REPRESENTATIONS

None.

8. **OBSERVATIONS**

8.1 Following consideration of the revised draft National Planning Framework 4 which was laid before parliament on 8th November 2022, the draft (yet to be formally adopted) is to be given no weight in the consideration of planning applications. Section 25 of the 1997 Act as amended requires applications to be determined in accordance with the development plan i.e. the adopted Moray

Local Development Plan 2020 (MLDP) unless material considerations indicate otherwise. The main planning issues are considered below:

8.2 Principal of Development (DP1 & DP5)

Policy DP5 supports the extension of rural business where there is a locational need for the site and the proposal is in accordance with all other relevant policies. The proposal forms part of a well-established business and the use will allow the continuation and consolidation of that business. There is a strong locational need for this development in this location alongside the existing business which includes several buildings and significant external storage. The proposal will allow a new sorting and picking facility to be installed which will increase efficiency and allow more recyclable material to be extracted from waste. Once this building is operational there will be no further need for external storage and vehicles will be unloaded within the building which will reduce the impact of weather. This picking and sorting machinery is similar to that in the existing building but it is more efficient. The proposal will allow the existing business to make the practices more efficient and external storage to cease. This will enhance the overall appearance of the site and reduce the risk of loose material escaping outwith the site particularly during in bad weather. The proposed building is suitably sited alongside an existing building within an established business complex. There are no immediate neighbours or other receptors who would be adversely impacted by the development. The use is appropriate to its setting and will not result in an overbearing loss of amenity. The proposal complies with policies DP1 (i) (e) and DP5.

8.3 **Design & Materials (DP1)**

The building has a basic rectangular footprint with a pitched roof. The walls will be a combination of concrete and metal sheeting and there will be metal sheeting on the roof. The metal sheeting will be blue to match existing buildings on site. The building has a simple and functional appearance that reflects the intended use and is in keeping with the character of existing buildings on site. The building is larger than the existing building on site but will be read in the context of the wider recycling complex. The site is on the edge of a disused airfield and any development is prominent in this setting. However, the site has a strong industrial character that is well established and this building is in keeping with that. The proposal is of a scale and character that is appropriate to the surrounding area and the development complies with policy DP1 (i) (a).

8.4 Landscaping & Biodiversity (EP2 & EP5)

Policy EP2 requires proposals for more than 1000m² to create new or enhance habitats of ecological and amenity value. This proposal is supported by a landscaping plan which shows an area of new planting at the entrance to the site alongside the public road. This includes an area of wildflower meadow along the roadside and planting of native species in the north east corner. The area of landscaping proposed is relatively small in relation to the overall site but the proposal is considered to be commensurate with the scale of development proposed in this application. The proposed landscaping will create new foraging and habitat opportunities for birds and other species. In addition to creating a new habitat the proposed area of landscaping will enhance the entrance to the side and will be of amenity value to the overall site. The

proposal will create a biodiversity and amenity enhancement and therefore comply with policies EP2 and EP5.

8.5 Flood Risk (EP12)

The site is identified on SEPA Flood Risk Maps as being at risk of both fluvial and pluvial flooding. SEPA have highlighted that there might be some doubt over the accuracy of the mapping in this location as they have no records of flooding in the vicinity or within the Dry Burn catchment. Nonetheless the site is identified on the maps and the proposal is assessed on that basis. SEPA advise that they have no objection on flood risk grounds. This assessment is based on the fact that there is a strong locational need to site this building alongside the existing operation and there is no change in the vulnerability of use of the site. Furthermore, it is noted that some of the material that will be stored in the proposed building is currently stored outside and this building would therefore reduce the level of material that might become mobile in the event of a flood. It is therefore concluded that the development will not be at significant risk of flooding nor will it increase the risk of flooding elsewhere. The proposal therefore accords with policy EP12.

8.6 **Drainage (EP12)**

It is noted above that the site is identified as being at risk of both fluvial and pluvial flooding. A detailed Drainage Impact Assessment has been provided in support of the application which sets out the justification for the proposed soakaway. Moray Flood Risk Management have reviewed and are content with this information, and have no objection to the proposals. A condition is recommended requiring the drainage proposals to be implemented in full in accordance with the proposed details. The proposals will ensure that surface water is effectively managed in a sustainable manner in accordance in with policy EP12.

8.7 Access and Parking (DP1)

No changes are proposed to the existing access from the public road or to the current parking arrangements. Given that the proposal does not represent a significant expansion in the operation the Transportation Manager is content that no alterations or improvements are required. A condition is recommended requiring the submission of a Construction Traffic Management Plan. This must include details of the route of construction deliveries, arrangements for unloading as well as the movement of construction vehicles on site. The recommended condition will ensure that construction traffic is effectively managed. The proposals comply with policy DP1.

Conclusion

The application will allow the consolidation of an existing business. The building is suitably sited and is designed in a manner that is appropriate to the surrounding area. The proposal accords with policy and all technical matters have been adequately addressed. The proposal is recommended for approval.

REASON(S) FOR DECISION

The Council's reason(s) for making this decision are: -

The proposal accords with the provisions of the development plan and there are no material considerations that indicate otherwise.

Author/Contact Lisa Macdonald Ext: 01343 563479

Officer: Senior Planning Officer

Beverly Smith Development Management & Building Standards Manager

APPENDIX

POLICY

Adopted Moray Local Development Plan 2015

Proposed Moray Local Development Plan 2020

PP1 PLACEMAKING

- a) Development must be designed to create successful, healthy places that support good physical and mental health, help reduce health inequalities, improve people's wellbeing, safeguard the environment and support economic development.
- b) A Placemaking Statement is required for residential developments of 10 units and above to be submitted with the planning application to articulate how the development proposal addresses the requirements of policy PP1 Placemaking and other relevant LDP policies and guidance. The Placemaking Statement must include sufficient information for the council to carry out a Quality Audit. Where considered appropriate by the council, taking account of the nature and scale of the proposed development and of the site circumstances, this shall include a landscaping plan, a topographical survey, slope analysis, site sections, 3D visualisations, a Street Engineering Review and a Biodiversity Plan. The Placemaking Statement must demonstrate how the development promotes opportunities for healthy living and working. The landscape plan must set out details of species type, size, timescales for planting and maintenance.
- c) To create successful, healthy places residential developments of 10 units and above must comply with Scottish Government policy Creating Places and Designing Streets and must incorporate the following fundamental principles:

(i) Character and Identity

- Create places that are distinctive to prevent homogenous 'anywhere' development;
- Provide a number of character areas reflecting site characteristics that have their own distinctive identity and are clearly distinguishable;
- Provide distinctiveness between and in each character area through a
 combination of measures including variation in urban form, street
 structure/network, architecture and masonry, accent features (such as
 porches), surrounds and detailing, materials (buildings and surfaces),
 colour, boundary treatments, hard/soft landscaping and a variety of
 approaches to tree species and planting that emphasises the hierarchy of
 open spaces and streets within a cohesive design strategy for the whole
 development;
- Distinctiveness must be reinforced along main thoroughfares, open spaces and places where people may congregate such as shopping/service centres;
- Retain, incorporate and/or respond to relevant elements of the landscape such as topography and planted features, natural and historic environment, and propose street naming (in residential developments of 20 units and above, where proposed names are to be submitted with the planning application) to retain and enhance local associations;

(ii) Healthier, Safer Environments

- Designed to prevent crime, fear of crime and anti-social behaviour with good levels of natural surveillance and security using treatments such as low boundary walls, dual frontages (principal rooms) and well-lit routes to encourage social interaction. Unbroken high boundary treatments such as wooden fencing and blank gables onto routes, open spaces and communal areas will not be acceptable.
- Designed to encourage physical exercise for people of all abilities.
- Create a distinctive urban form with landmarks, key buildings, vistas, gateways and public art to provide good orientation and navigation through the development.
- Provide a mix of compatible uses, where indicated within settlement statements, integrated into the fabric of buildings within the street.
- Prioritise pedestrians and cyclists by providing a permeable movement framework that incorporates desire lines (including connecting to and upgrading existing desire lines) and is fully integrated with the surrounding network to create walkable neighbourhoods and encourage physical activity.
- Integrate multi- functional active travel routes, green and open space into layout and design, to create well connected places that encourage physical activity, provide attractive spaces for people to interact and to connect with nature.
- Create safe streets that influence driver behaviour to reduce vehicle speeds that are appropriate to the local context such as through shorter streets, reduced visibility and varying the building line.
- Provide seating opportunities within streets, paths and open spaces for all generations and mobility's to interact, participate in activity, and rest and reflect.
- Provide for people with mobility problems or a disability to access buildings, places and open spaces.
- Create development with public fronts and private backs.
- Maximise environmental benefits through the orientation of buildings, streets and open space to maximise the health benefits associated with solar gain and wind shelter.

(iii) Housing Mix

- Provide a wide range of well integrated tenures, including a range of house types and plot sizes for different household sizes, incomes and generations and meet the affordable and accessible requirements of policy DP2 Housing.
- All tenures of housing should have equal access to amenities, greenspace and active travel routes.

(iv) Open Spaces/Landscaping

 Provide accessible, multi-functional open space within a clearly defined hierarchy integrated into the development and connected via an active travel network of green/blue corridors that are fully incorporated into the development and to the surrounding area, and meet the requirements of policy EP5 Open Space and the Open Space Strategy Supplementary Guidance and Policy EP12 Managing the Water Environment and

- Drainage Impact Assessment for New Developments Supplementary Guidance.
- Landscaped areas must provide seasonal variation, (mix of planting and colour) including native planting for pollination and food production.
- Landscaping areas that because of their size, shape or location would not form any useable space or that will not positively contribute to the character of an area will not contribute to the open space requirements of Policy EP4 Open Space.
- Semi-mature tree planting and shrubs must be provided along all routes with the variety of approaches reflecting and accentuating the street hierarchy.
- Public and private space must be clearly defined.
- Play areas (where identified) must be inclusive, providing equipment so the facility is for every child/young person regardless of ability and provided upon completion of 50% of the character area.
- Proposals must provide advance landscaping identified in site designations and meet the quality requirements of policy EP5 Open Space.
- Structural landscaping must incorporate countryside style paths (such as bound or compacted gravel) with waymarkers.
- Maintenance arrangements for all paths, trees, hedging, shrubs, play/ sports areas, roundabouts and other open/ green spaces and blue/green corridors must be provided.

v) Biodiversity

- Create a variety of high quality multi- functional green/blue spaces and networks that connect people and nature, that include trees, hedges and planting to enhance biodiversity and support habitats/wildlife and comply with policy EP2 Biodiversity and Geodiversity and EP5 Open Space.
- A plan detailing how different elements of the development will contribute to supporting biodiversity must be included in the design statement submitted with the planning application.
- Integrate green and blue infrastructure such as swales, permeable paving, SUDS ponds, green roofs and walls and grass/wildflower verges into streets, parking areas and plots to sustainably address drainage and flooding issues and enhance biodiversity from the outset of the development.
- Developments must safeguard and where physically possible extend or enhance wildlife corridors and green/blue networks and prevent fragmentation of existing habitats.

(vi) Parking

- Car parking must not dominate the streetscape to the front or rear of properties. On all streets a minimum of 50% of car parking must be provided to the side or rear and behind the building line with a maximum of 50% car parking within the front curtilage or on street, subject to the visual impact being mitigated by hedging, low stone boundary walls or other acceptable treatments that enhance the streetscape.
- Provide semi-mature trees and planting within communal private and public/visitor parking areas and on-street parking at a maximum interval of 4 car parking spaces.

- Secure and covered cycle parking and storage, car sharing spaces and electric car charging points must be provided in accordance with policy DP1 Development Principles.
- Parking areas must use a variation in materials to reduce the visual impact on the streetscene.

(vii) Street Layout and Detail

- Provide a clear hierarchy of streets reinforced through street width, building density and street and building design, materials, hard/soft landscaping and a variety of approaches to tree planting and shrubs.
- Streets and connecting routes should encourage walking and cycling over use of the private car by providing well connected, safe and appealing routes.
- Design junctions to prioritise pedestrians, accommodate active travel and public transport and service/emergency vehicles to reflect the context and urban form and ensure that the street pattern is not standardised.
- Dead-end streets/cul-de-sacs will only be selectively permitted such as on rural edges or where topography, site size, shape or relationship to adjacent developments prevent an alternative more permeable layout. These must be short, serving no more than 10 units and provide walking and cycling through routes to maximise connectivity to the surrounding area.
- Where a roundabout forms a gateway into, or a landmark within, a town and/or a development, it must be designed to create a gateway feature or to contribute positively to the character of the area.
- Design principles for street layouts must be informed by a Street Engineering Review (SER) and align with Roads Construction Consent (RCC) to provide certainty that the development will be delivered as per the planning consent.
- (d) Future masterplans will be prepared through collaborative working and in partnership between the developer and the council for Lochyhill (Forres), Barhill Road (Buckie), Elgin Town Centre/Cooper Park, Elgin North East, Clarkly Hill, Burghead and West Mosstodloch. Masterplans that are not prepared collaboratively and in partnership with the council will not be supported. Masterplans that are approved will be Supplementary Guidance to the Plan.
- (e) Proposals for sites must reflect the key design principles and safeguard or enhance the green networks set out in the Proposals Maps and Settlement Statements. Alternative design solutions may be proposed where justification is provided to the planning authority's satisfaction to merit this.

PP2 SUSTAINABLE ECONOMIC GROWTH

Development proposals which support the Moray Economic Strategy to deliver sustainable economic growth will be supported where the quality of the natural and built environment is safeguarded, there is a clear locational need and all potential impacts can be satisfactorily mitigated.

PP3 INFRASTRUCTURE & SERVICES

Development must be planned and co-ordinated with infrastructure to ensure that places function properly and proposals are adequately served by infrastructure and services.

- a) In relation to infrastructure and services developments will be required to provide the following as may be considered appropriate by the planning authority, unless these requirements are considered not to be necessary:
 - Education, Health, Transport, Sports and Recreation and Access facilities in accord with Supplementary Guidance on Developer Obligations and Open Space.
 - ii) Green infrastructure and network requirements specified in policy EP5 Open Space, Town and Village Maps and, contained within Supplementary Guidance on the Open Space Strategy, Masterplans and Development Briefs.
 - iii) Mitigation/modification to the existing transport network (including road and rail) to address the impact of the proposed development in terms of safety and efficiency. This may include but not be limited to passing places, road widening, junction enhancement, bus stop infrastructure, and drainage infrastructure. A number of potential road and transport improvements are identified and shown on the Town and Village Maps as Transport Proposals (TSP's) including the interventions in the Elgin Transport Strategy. These requirements are not exhaustive and do not pre-empt any measures which may result from the Transport Assessment process.
 - iv) Electric car charging points must be provided at all commercial and community parking facilities. Access to charging points must also be provided for residential properties, where in-curtilage facilities cannot be provided to any individual residential property then access to communal charging facilities should be made available. Access to other nearby charging facilities will be taken into consideration when identifying the need for communal electric charging points.
 - v) Active Travel and Core Path requirements specified in the Council's Active Travel Strategy and Core Path Plan.
 - vi) Safe transport and access routes linking to existing networks and mitigating the impacts of development off-site.
 - vii) Information Communication Technology (ICT) and fibre optic broadband connections for all premises unless justification is provided to substantiate it is technically unfeasible.
 - viii) Foul and surface water drainage, including Sustainable Urban Drainage Systems (SUDS), including construction phase SUDS.
 - ix) Measures that implement the waste management hierarchy as defined in the Zero Waste Plan for Scotland including the provision of local waste storage and recycling facilities designed into the development in accord with policy PP1 Placemaking. For major applications a site waste management plan may be required to ensure that waste minimisation is achieved during the construction phase.

- x) Infrastructure required to improve or increase capacity at Water Treatment Works and Waste Water Treatment Works will be supported subject to compliance with policy DP1.
- xi) A utilities plan setting out how existing and new utility (including gas, water, electricity pipelines and pylons) provision has been incorporated into the layout and design of the proposal. This requirement may be exempted in relation to developments where the council considers it might not be appropriate, such as domestic or very small scale built developments and some changes of use.

b) Development proposals will not be supported where they:

- i) Create new accesses onto trunk roads and other main/key routes (A941 & A98) unless significant economic benefits are demonstrated or such access is required to facilitate development that supports the provisions of the development plan.
- ii) Adversely impact on active travel routes, core paths, rights of way, long distance and other access routes and cannot be adequately mitigated by an equivalent or better alternative provision in a location convenient for users.
- iii) Adversely impact on blue/green infrastructure, including green networks important for wildlife unless an equivalent or better alternative provision will be provided.
- iv) Are incompatible with key waste sites at Dallachy, Gollanfield, Moycroft and Waterford and would prejudice their operation.
- v) Adversely impact on community and recreational sites, buildings or infrastructure including CF designations and cannot be adequately mitigated.
- vi) Adversely impact on flood alleviation and mitigation infrastructure.
- vii) Compromise the economic viability of bus or rail facilities.

c) Harbours

Development within and diversification of harbours to support their sustainable operation will be supported subject to compliance with other policies and settlement statements.

d) Developer Obligations

Developer obligations will be sought to mitigate any measurable adverse impact of a development proposal on local infrastructure, including education, healthcare, transport (including rail), sports and recreational facilities and access routes. Obligations will be sought to reduce, eliminate or compensate for this impact. Developer obligations may also be sought to mitigate any adverse impacts of a development, alone or cumulatively with other developments in the area, on the natural environment.

Where necessary obligations that can be secured satisfactorily by means of a planning condition attached to planning permission will be done this way. Where this cannot be achieved, the required obligation will be secured through a planning agreement in accordance with Circular 3/2012 on Planning Obligations.

Developer obligations will be sought in accordance with the Council's Supplementary Guidance on Developer Obligations. This sets out the anticipated infrastructure requirements, including methodology and rates.

Where a developer considers that the application of developer obligations renders a development commercially unviable a viability assessment and 'open-book accounting' must be provided by the developer which Moray Council, via the District Valuer, will verify, at the developer's expense. Should this be deemed accurate then the Council will enter into negotiation with the developer to determine a viable level of developer obligations.

The Council's Developer Obligations Supplementary Guidance provides further detail to support this policy.

DP1 DEVELOPMENT PRINCIPLES

This policy applies to all development, including extensions and conversions and will be applied reasonably taking into account the nature and scale of a proposal and individual circumstances.

The Council will require applicants to provide impact assessments in order to determine the impact of a proposal. Applicants may be asked to determine the impacts upon the environment, transport network, town centres, noise, air quality, landscape, trees, flood risk, protected habitats and species, contaminated land, built heritage and archaeology and provide mitigation to address these impacts.

Development proposals will be supported if they conform to the relevant Local Development Plan policies, proposals and additional guidance, meet the following criteria and address their individual and cumulative impacts:

(i) Design

- The scale, density and character must be appropriate to the surrounding area and create a sense of place (see Policy PP1) and support the principles of a walkable neighbourhood.
- b) The development must be integrated into the surrounding landscape which will include safeguarding existing trees and undertaking replacement planting to include native trees for any existing trees that are felled, and safeguarding any notable topographical features (e.g. distinctive knolls), stone walls and existing water features by avoiding channel modifications and culverting. A tree survey and tree protection plan must be provided with planning applications for all proposals where mature trees are present on site or that may impact on trees outwith the site. The strategy for new tree provision should follow the principles of the "Right Tree in the Right Place".
- c) Make provision for new open space and connect to existing open space under the requirements of Policy EP5 and provide details of the future maintenance of these spaces. A detailed landscape plan must be submitted with planning applications and include information about green/blue infrastructure, tree species, planting, ground/soil conditions, and natural and man-made features (e.g. grass areas, wildflower verges, fencing, walls, paths, etc.).

- d) Demonstrate how the development will conserve and enhance the natural and built environment and cultural heritage resources, retain original land contours and integrate into the landscape.
- e) Proposals must not adversely impact upon neighbouring properties in terms of privacy, daylight or overbearing loss of amenity.
- f) Proposals do not result in backland development or plots that are subdivided by more than 50% of the original plot. Sub-divided plots must be a minimum of 400m2, excluding access and the built-up area of the application site will not exceed one-third of the total area of the plot and the resultant plot density and layout reflects the character of the surrounding area.
- g) Pitched roofs will be preferred to flat roofs and box dormers are not acceptable.
- h) Existing stone walls on buildings and boundaries must be retained.

 Alterations and extensions must be compatible with the character of the existing building in terms of design, form, choice of materials and positioning and meet all other relevant criteria of this policy.
- Proposals must orientate and design buildings to maximise opportunities for solar gain.
- j) All developments must be designed so as to ensure that all new buildings avoid a specified and rising proportion of the projected greenhouse gas emissions from their use (calculated on the basis of the approved design and plans for the specific development) through the installation and operation of low and zerocarbon generating technologies.

(ii) Transportation

- a) Proposals must provide safe entry and exit from the development, including the appropriate number and type of junctions, maximise connections and routes for pedestrians and cyclists, including links to active travel and core path routes, reduce travel demands and ensure appropriate visibility for all road users at junctions and bends. Road, cycling, footpath and public transport connections and infrastructure must be provided at a level appropriate to the development and connect people to education, employment, recreation, health, community and retail facilities.
- b) Car parking must not dominate the street scene and must be provided to the side or rear ¬and behind the building line. Maximum (50%) parking to the front of buildings and on street may be permitted provided that the visual impact of the parked cars is mitigated by hedging or low stone boundary walls. Roadways with a single carriageway must provide sufficient off road parking to avoid access routes being blocked to larger service vehicles and prevent parking on pavements.
- c) Provide safe access to and from the road network, address any impacts on road safety and the local road, rail and public transport network. Any impacts identified through Transport Assessments/ Statements must be identified and mitigated. This may include but would not be limited to, passing places, road

widening, junction improvements, bus stop infrastructure and drainage infrastructure. A number of potential mitigation measures have been identified in association with the development of sites and the most significant are shown on the Proposals Map as TSP's.

- d) Provide covered and secure facilities for cycle parking at all flats/apartments, retail, community, education, health and employment centres.
- e) Garages and parking provision must be designed to comply with Moray Council parking specifications see Appendix 2.
- f) The road layout must be designed to allow for the efficient mechanical sweeping of all roadways and channels, paviors, turning areas and junctions. The road layout must also be designed to enable safe working practices, minimising reversing of service vehicles, with hammerheads minimised in preference to turning areas such as road stubs or hatchets, and to provide adequate space for the collection of waste and movement of waste collection vehicles.
- g) The road and house layout in urban development should allow for communal refuse collection points where the design does not allow for individual storage within the curtilage and / or collections at kerbside. Communal collection points may either be for the temporary storage of containers taken by the individual householder or for the permanent storage of larger containers. The requirements for a communal storage area are stated within the Council's Kerbside Collection Policy, which will be a material consideration.
- h) Road signs should be minimised designed and placed at the back of footpaths to reduce street clutter, avoid obstructing pedestrian movements and safeguarding sightlines;
- i) Within communal parking areas there will be a requirement for electric car charging points. Parking spaces for car sharing must be provided where a need is identified by the Transportation Manager.

(iii) Water environment, pollution, contamination

- Acceptable water and drainage provision must be made, including the use of sustainable urban drainage systems (SUDS) for dealing with surface water including temporary/ construction phase SUDS (see Policy EP12).
- b) New development should not be located in areas at flood risk or increase vulnerability to flooding (see Policy EP12). Exceptions to this would only be considered in specific circumstances, e.g. extension to an existing building or change of use to an equal or less vulnerable use. Where this exception is applied the proposed development must include resilience measures such as raised floor levels and electrical sockets.
- c) Proposals must avoid major hazard sites and address any potential risk of pollution including ground water contamination in accordance with recognised pollution prevention and control measures.

- d) Proposals must protect and wherever practicable enhance water features through for example naturalisation of watercourses by introducing a more natural planform and removing redundant or unnecessary structures.
- e) Proposals must address and sufficiently mitigate any contaminated land issues.
- f) Make acceptable arrangements for waste collection and management and encourage recycling.
- g) Avoid sterilising significant workable reserves of minerals, prime agricultural land or productive forestry.
- h) Proposals must avoid areas at risk of coastal erosion and coastal change.

DP5 BUSINESS & INDUSTRY

a) Development of employment land is supported to deliver the aims of the Moray Economic Strategy. A hierarchical approach will be taken when assessing proposals for business and industrial uses. New and existing employment designations are set out in Settlement Statements and their description identifies where these fall within the policy hierarchy.

Proposals must comply with Policy DP1, site development requirements within town and village statements, and all other relevant policies within the Plan. Office development that will attract significant numbers of people must comply with Policy DP7 Retail/Town Centres.

Efficient energy and waste innovations should be considered and integrated within developments wherever possible.

b) Business Parks

Business parks will be kept predominantly for 'high-end' businesses such as those related to life sciences and high technology uses. These are defined as Class 4 (business) of the Town and Country Planning (Use Classes) (Scotland) Order 1997. This applies to new proposals as well as redevelopment within established Business Parks.

Proposals for the development of new business parks must adhere to the key design principles set out in town statements or Development Frameworks adopted by the Council.

c) Industrial Estates

Industrial Estates will be primarily reserved for uses defined by Classes 4 (business), 5 (general) and 6 (storage and distribution) of the Town and Country Planning (Use Classes) (Scotland) Order 1997. This applies to new proposals as well as redevelopment within established Industrial Estates. Industrial Estates could be suitable sites for waste management facilities.

d) Existing Business Areas

Long established business uses will be protected from non-conforming uses (e.g. housing). The introduction or expansion of non-business uses (e.g. retail) will not be permitted, except where the total redevelopment of the site is proposed.

e) Other Uses

Class 2 (business and financial), 3 (food and drink), 11 (assembly and leisure) and activities which do not fall within a specific use class (sui generis), including waste management facilities will be considered in relation to their suitability to the business or industrial area concerned, their compatibility with neighbouring uses and the supply of serviced employment land. Retail uses will not be permitted unless they are considered ancillary to the principal use (e.g. manufacture, wholesale). For this purpose, 'ancillary' is taken as being linked directly to the existing use of the unit and comprising no more than 10% of the total floor area up to a total of 1,000 sq metres (gross) or where a sequential approach in accordance with town centre first principles has identified no other suitable sites and the proposal is in accordance with all other relevant policies and site requirements are met.

f) Areas of Mixed Use

Proposals for a mix of uses where site specific opportunities are identified within Industrial Estate designations in the Settlement Statement, will be considered favourably where evidence is provided to the authority's satisfaction that the proposed mix will enable the servicing of employment land and will not compromise the supply of effective employment land. A Development Framework that shows the layout of the whole site, range of uses, landscaping, open space and site specific design requirements must be provided. The minimum levels of industrial use specified within designations must be achieved on the rest of the site.

g) Rural Businesses and Farm Diversification

Proposals for new business development and extensions to existing businesses in rural locations including tourism and distillery operations will be supported where there is a locational need for the site and the proposal is in accordance with all other relevant policies.

A high standard of design appropriate to the rural environment will be required and proposals involving the rehabilitation of existing properties (e.g. farm steadings) to provide business premises will be encouraged.

Outright retail activities will be considered against policy DP7, and impacts on established shopping areas, but ancillary retailing (e.g. farm shop) will generally be acceptable.

Farm diversification proposals and business proposals that will support the economic viability of the farm business are supported where they meet the requirements of all other relevant Local Development Plan policies.

h) Inward Investment Sites

The proposals map identifies a proposed inward investment site at Dallachy which is safeguarded for a single user business proposal seeking a large (up to 40ha), rural site. Additional inward investment sites may be identified during the lifetime of the Plan.

Proposals must comply with Policy DP1 and other relevant policies.

EP2 BIODIVERSITY

All development proposals must, where possible, retain, protect and enhance features of biological interest and provide for their appropriate management. Development must

safeguard and where physically possible extend or enhance wildlife corridors and green/blue networks and prevent fragmentation of existing habitats.

Development should integrate measures to enhance biodiversity as part of multi-functional spaces/ routes.

Proposals for 4 or more housing units or 1000 m2 or more of commercial floorspace must create new or, where appropriate, enhance natural habitats of ecological and amenity value.

Developers must demonstrate, through a Placemaking Statement where required by Policy PP1 which incorporates a Biodiversity Plan, that they have included biodiversity features in the design of the development. Habitat creation can be achieved by providing links into existing green and blue networks, wildlife friendly features such as wildflower verges and meadows, bird and bat boxes, amphibian friendly kerbing, wildlife crossing points such as hedgehog highways and planting to encourage pollination, wildlife friendly climbing plants, use of hedges rather than fences, incorporating biodiversity measures into SUDS and retaining some standing or lying dead wood, allotments, orchards and woodlands.

Where development would result in loss of natural habitats of ecological amenity value, compensatory habitat creation will be required where deemed appropriate.

EP12 MANAGEMENT AND ENHANCEMENT OF THE WATER ENVIRONMENT a) Flooding

New development will not be supported if it would be at significant risk of flooding from any source or would materially increase the possibility of flooding elsewhere. For development at or near coastal locations, this includes consideration of future flooding that may be caused by sea level rise and/or coastal change eroding existing natural defences in the medium and long term.

Proposals for development in areas considered to be at risk from flooding will only be permitted where a flood risk assessment to comply with the recommendations of Scottish Planning Policy and to the satisfaction of Scottish Environment Protection Agency and the Council is provided by the applicant.

There are different levels of flood risk assessment dependent on the nature of the flood risk. The level of assessment should be discussed with the Council prior to submitting a planning application.

- Level 1 a flood statement with basic information with regard to flood risk.
- **Level 2** full flood risk assessment providing details of flood risk from all sources, results of hydrological and hydraulic studies and any appropriate proposed mitigation.

Assessments must demonstrate that the development is not at risk of flooding and would not increase the probability of flooding elsewhere. Level 2 flood risk assessments must be signed off by a competent professional. The Flood Risk Assessment and Drainage Impact Assessment for New Development Supplementary Guidance provides further detail on the information required.

Due to continuing changes in climatic patterns, the precautionary principle will apply when reviewing any application for an area at risk from inundation by floodwater. Proposed development in coastal areas must consider the impact of tidal events and wave action when assessing potential flood risk.

The following limitations on development will also be applied to take account of the degree of flooding as defined in Scottish Planning Policy;

- In areas of little to no risk (less than 0.1%), there will be no general constraint to development.
- b) Areas of low to medium risk (0.1% to 0.5%) will be considered suitable for most development. A flood risk assessment may be required at the upper end of the probability range i.e. (close to 0.5%) and for essential civil infrastructure and the most vulnerable uses. Water resistant materials and construction may be required. Areas within this risk category will generally not be suitable for civil infrastructure. Where civil infrastructure must be located in these areas or is being substantially extended, it should be designed to be capable of remaining operational and accessible during flooding events.
- c) Areas of medium to high risk (0.5% or above) may be suitable for:
 - Residential, institutional, commercial and industrial development within built up areas provided that flood protection measures to the appropriate standard already exist and are maintained, are under construction, or are a planned measure in a current flood management plan.
 - Essential infrastructure within built up areas, designed and constructed to remain operational during floods and not impede water flow.
 - Some recreational, sport, amenity and nature conservation uses, provided appropriate evacuation procedures are in place, and
 - Employment related accommodation e.g. caretakers or operational staff.

Areas within these risk categories will generally not be suitable for the following uses and where an alternative/lower risk location is not available ¬¬:

- Civil infrastructure and most vulnerable uses.
- Additional development in undeveloped and sparsely developed areas, unless a location is essential for operational reasons e.g. for navigation and water based recreation, agriculture, transport or utilities infrastructure (which should be designed to be operational during floods and not impede water flows).
- New caravan and camping sites

Where development is permitted, measures to protect against or manage flood risk will be required and any loss of flood storage capacity mitigated to achieve a neutral or better outcome. Water resistant materials and construction must be used where appropriate. Land raising and elevated buildings on structures such as stilts are unlikely to be acceptable.

b) Surface Water Drainage: Sustainable Urban Drainage Systems (SUDS)
Surface water from development must be dealt with in a sustainable manner that has a neutral effect on flooding or which reduces the risk of flooding. The method of dealing with surface water must also avoid pollution and promote habitat enhancement and amenity. All sites must be drained by a sustainable drainage system (SUDS) designed in line with current CIRIA guidance. Drainage systems must contribute to enhancing existing "blue" and "green" networks while contributing to place-making, biodiversity, recreational, flood risk and climate change objectives.

When considering the appropriate SUDS design for the development the most sustainable methods, such as rainwater harvesting, green roofs, bio retention systems, soakaways, and permeable pavements must be considered first. If it is necessary to include surface water attenuation as part of the drainage system, only above ground attenuation solutions will be considered, unless this is not possible due to site constraints.

If below ground attenuation is proposed the developer must provide a robust justification for this proposal. Over development of a site or a justification on economic grounds will not be acceptable. When investigating appropriate SUDS solutions developers must integrate the SUDS with allocated green space, green networks and active travel routes to maximise amenity and biodiversity benefits.

Specific arrangements must be made to avoid the issue of permanent SUDS features becoming silted-up with run-off. Care must be taken to avoid the spreading and/or introduction of invasive non-native species during the construction of all SUDS features. On completion of SUDS construction the developer must submit a comprehensive Operation and Maintenance Manual. The ongoing maintenance of SUDS for all new development will be undertaken through a factoring agreement, the details of which must be supplied to the Planning Authority.

All developments of less than 3 houses or a non-householder extension under 100 square metres must provide a Drainage Statement. A Drainage Assessment will be required for all developments other than those identified above.

c) Water Environment

Proposals, including associated construction works, must be designed to avoid adverse impacts upon the water environment including Ground Water Dependent Terrestrial Ecosystems and should seek opportunities for restoration and/or enhancement, if appropriate. The Council will only approve proposals impacting on water features where the applicant provides a report to the satisfaction of the Council that demonstrates that any impact (including cumulative) on water quality, water quantity, physical form (morphology), river hydrology, sediment transport and erosion, coastal processes (where relevant) nature conservation (including protected species), fisheries, recreational, landscape, amenity and economic and social impact can be adequately mitigated.

The report must consider existing and potential impacts up and downstream of the development particularly in respect of potential flooding. The Council operates a presumption against the culverting of watercourses and any unnecessary engineering works in the water environment.

A buffer strip of at least 6 metres between any new development and all water features is required and should be proportional to the bank width and functional river corridor (see table on page 96). This must achieve the minimum width within the specified range as a standard, however, the actual required width within the range should be calculated on a case by case basis by an appropriately qualified individual. These must be designed to link with blue and green networks, including appropriate native riparian vegetation and can contribute to open space requirements.

Developers may be required to make improvements to the water environment as part of the development. Where a Water Framework Directive (WFD)¬ water body specific objective is within the development boundary, or in proximity, developers will need to address this within the planning submission through assessment of potential measures to address the objective and implementation, unless adequate justification is provided. Where there is no WFD objective the applicant should still investigate the potential for watercourse restoration along straightened sections or removal of redundant structures and implement these measures where viable.

Width to watercourse (top of bank) Less than 1m 6m 1-5m 6-12m 5-15m 12-20m 15m+ 20m+

The Flood Risk Assessment and Drainage Impact Assessment for New Development Supplementary Guidance provides further detail on the information required to support proposals.

EP13 FOUL DRAINAGE

All development within or close to settlements (as defined in the Local Development Plan) of more than 2,000 population must connect to the public sewerage system unless connection is not permitted due to lack of capacity. In such circumstances, temporary provision of private sewerage systems may be allowed provided Scottish Water has confirmed investment to address this constraint has been allocated within its investment Programme and the following requirements have been met;

- Systems must not have an adverse effect on the water environment
- Systems must be designed and built to a standard which will allow adoption by Scottish Water
- Systems must be designed such that they can be easily connected to a public sewer
 in the future. Typically this will mean providing a drainage line up to a likely point of
 connection.

All development within or close to settlements (as above) of less than 2,000 population will require to connect to public sewerage except where a compelling case is made otherwise. Factors to be considered in such a case will include size of the proposed development, whether the development would jeopardise delivery of public sewerage infrastructure and existing drainage problems within the area.

Where a compelling case is made, a private system may be acceptable provided it does not pose or add a risk of detrimental effects, including cumulative, to the natural and built environment, surrounding uses or amenity of the general area.

Where a private system is deemed to be acceptable, within settlements as above or small scale development in the countryside, a discharge to land, either full soakaway or raised mound soakaway, compatible with Technical Handbooks (which sets out guidance on how proposals may meet the Building Regulations) must be explored prior to considering a discharge to surface waters.

EP14 POLLUTION, CONTAMINATION & HAZARDS

a) Pollution

Development proposals which may cause significant air, water, soil, light or noise pollution or exacerbate existing issues must be accompanied by a detailed assessment report on the levels, character and transmission of the potential pollution with measures to mitigate impacts. Where significant or unacceptable impacts cannot be mitigated, proposals will be refused.

b) Contamination

Development proposals on potentially contaminated land will be approved where they comply with other relevant policies and;

- i) The applicant can demonstrate through site investigations and risk assessment, that the site is in a condition suitable for the proposed development and is not causing significant pollution of the environment; and
- ii) Where necessary, effective remediation measures are agreed to ensure the site is made suitable for the new use and to ensure appropriate disposal and/ or treatment of any hazardous material.

c) Hazardous sites

Development proposals must avoid and not impact upon hazardous sites or result in public safety concerns due to proximity or use in the vicinity of hazardous sites.

EP8 HISTORIC ENVIRONMENT

a) Scheduled Monuments and Unscheduled Archaeological Sites of Potential National Importance.

Where a proposed development potentially has a direct impact on a Scheduled Monument, Scheduled Monument Consent (SMC) is required, in addition to any other necessary consents. Historic Environment Scotland manage these consents.

Development proposals will be refused where they adversely affect the integrity of the setting of Scheduled Monuments and unscheduled archaeological sites of potential national importance unless the developer proves that any significant adverse effects are clearly outweighed by exceptional circumstances, including social or economic benefits of national importance.

b) Local Designations

Development proposals which adversely affect sites of local archaeological importance or the integrity of their settings will be refused unless;

- Local public benefits clearly outweigh the archaeological value of the site, and
- Consideration has been given to alternative sites for the development and preservation in situ is not possible.
- Where possible any adverse effects can be satisfactorily mitigated at the developer's expense.

The Council will consult Historic Environment Scotland and the Regional Archaeologist on development proposals which may affect Scheduled Monuments, nationally important archaeological sites and locally important archaeological sites.